Walking Festivals 2011

Pendle Walking Festival 3rd to 11th September Tel: (01282) 661981

Email: tourism@pendle.gov.uk www.visitpendle.com

Rural Rossendale Foodie **Walking Festival** 30th September to 3rd October

Tel: Wendy Davison 07746 556337 Email: wendydavison@btopenworld.com www.ruralrossendale.co.uk

Pennine Lancashire







3 in a Bar is Darwen's newest Live Music Cafe Bar. We offer a fine selection of live music and real ale in relaxed, elegant surroundings.

Weekly events include:

Wednesday nights - Open Mic: Your chance to shine! Come along and play, sing or jam your own or with others. From 7pm.

2nd Thursday of the month - Wine about books: join us if you have a love of books (or wine!) for a relaxed, sociable and fun night.

3rd Thursday of the month - Folk and Acoustic Roots Night: sing, jam, play, relax, enjoy, listen! All welcome. From 7pm.

Every Friday and Saturday night (over 25s) - live music. Join us for the very best in local, regional and national bands and artistes. Always FREE Entry all night.

Planning a Party? Our upstairs Room could be the perfect place for you..

- · All events catered for
- · DJ included
- Food available
- Fully Staffed Live Bands and Artistes available
 Private Bar
- · Table Service available

Please ask at the Bar for more details or contact Erica on 01254 707 184 or 07923 800 231

3 in a Bar, Belgrave Cottage, Belgrave Road, Darwen, BB3 2RP

Weavers Way Walking and cycling festival



Large print copies of this programme are available on request, please telephone 01254 55423 or email: countryside@blackburn.gov.uk



Please note that all event information was correct at time of going to print.


The Festival has been organised by Blackburn with Darwen Borough

Council. Thanks go to the hard work put in by Countryside Services, Health and Fitness, 3 in a Bar, Living Streets, Blackburn and Darwen group of the Ramblers Association and other dedicatedindividuals who lead and back-up the walks.

www.blackburn.gov.uk/parks



Weavers Way Walking and cycling festival







www.westpenninemoors.com

www.blackburn.gov.uk/parks

(01254) 55423




- · visit: www.westpenninemoors.com email: countryside@blackburn.gov.uk
- · contact the Countryside Services
 - email: wpminfo@uuplc.co.uk
- contact Great House information centre 01204 691549
 - look up the Explorer map 287, West Pennine Moors
 - · the long distance footpath the Witton Weavers Way
 - · scenic woodlands and reservoirs
 - unspoilt moorlands · getting close to nature
 - The West Pennine Moors has lots to offer

West Pennine Moors of countryside, most of this falls within the beautiful More than 80% of Blackburn and Darwen is made up

Did you know?

The West Pennine Moors on your doorstep





The new range of South West neighbourhood Walks



Secretary on **01254 671269** For further information contact the

Visit the website at $\mathbf{www.ramblers.org.uk/join}$

what we are doing, why not join us today. access to our countryside. If you love walking and support brotected and maintained and campaign for greater public footpaths in Lancashire and the West Pennine Moore are The Ramblers work to ensure that the unique network of



Telephone (O1254) 55423 Email: countryside@blackburn.gov.uk For more information or to be added to our mailing list

> parks and countryside! discover Blackburn with Darwen's adventures and treasure trails; countryside walks, wildlife activities and events including and Darwen. Plenty of fun free going on, in and around Blackburn Events Guide and discover what's pick up the new Parks and Countryside events and family activities? It so, Interested in guided walks, outdoor

Parks and Countryside

Discover Blackburn with Darwen's

or Bev Little on (01254) 694503. information contact Nick Burton at Witton Park. For further Guided cycle rides for all abilities "Wheels Around Witton"

Bev Little on (01254) 694503 information contact Mick Burton or throughout the week. For further various times and venues Guided walks for all abilities at

"Walk This Way"



Welcome to the Weavers Way Walking and Cycling Festival

Walking and riding activities are free, fun, healthy and a great way to make new friends!

Join us on this nine day festival of over 30 walking or riding events for all ages and abilities - 2-15 miles.

Explore the beautiful countryside in East Lancashire around Blackburn and Darwen, including the unspoilt West Pennine Moors.

Grade: 🗸 easy pace VV moderate pace ✓✓✓ brisk pace

a booking essential

packed lunch required

refreshments and toilet facilities

cycling event

e starting point at railway station

event suitable for buggies

Safurday oz July zon

9:30am **Turton Tower Trek** 5 Miles Grade: VV

A walk highlighting the great variety of countryside on offer in the West Pennine Moors - through woods, along riversides and reservoirs passing the historic tower at Turton along the way.

Meet: Barlow Institute, **Edgworth, Nr Bolton** BL7 0AP Map Ref: SD 742 168

Discovery Trail at Witton Country Park

2 Miles Grade: 🗸 🚻 📢

Free Family Prize Trail taking place throughout the day at Witton Country Park. This event is family friendly and the self guided trail takes approx 30 mins. There will also be a push chair friendly trail available on request.

Meet: Witton Country Park Visitor Centre, Preston Old Road, Blackburn BB2 2TP Map Ref: SD 658 274

Sunday os July zoll

I0am **Park and Tower**

6 Miles Grade: 🗸 🗸 🚻

Take a walk from Bold Venture Park and admire some of the most stunning natural beauty spots of the West Pennine moors. This walk will take you to Tockholes and the lubilee Tower Cirular before ending back down at Bold Venture Park.

Meet: Bold Venture Park Gates, Inverness Road, Darwen

BB3 2SE Map Ref: SD 696 221

Teddy Bears Picnic Walk 2 Miles Grade: 🗸 🚮

Bring your teddy, picnic and blankets to Sunnyhurst Wood and enjoy the story of Goldilocks and the Three Bears performed by Pendle Productions. Follow the clues to reach the end of the journey. The walk will be lead by Living Streets and Residents of Sunnyhurst

Association. Meet: Lychgate-near Sunnyhurst Pub, Tockholes Rd, Darwen, BB3 0LA Map Ref: SD 678 230

Monday ou July zou

I0am

The Living Streets Blackburn Town Walks - Ewood

2 Miles Grade: 🗸 🚺

A walk around the Ewood area of Blackburn that takes in the River Darwen Parkway and other local amenities. The route is part of the SW Neighbourhood map project and every walker will receive a free copy of the map. The walk starts at Ivy Street Community Centre, Blackburn and will finish there with refreshments.

Meet: Ivy Street Community

BB2 3RR Map Ref: SD 682 268

Centre, Ivy St, Blackburn

Station to Station Walk -**Entwistle to Bromley Cross** 5 Miles Grade: 🗸 🖍 🌓 😂

A linear walk via Wayoh and Jumbles connecting the two stations on the Blackburn-Bolton railway line. Arrive at Entwistle on the 10.01am from Blackburn and return from Bromley Cross station. Return rail fare required to Bromley Cross from Blackburn.

Meet: Entwistle Railway Station, Overshores Road. **Entwistle, Turton, Bolton** BL7 0LU Map Ref: SD 728 179

Beamers Trail Walk

6 Miles Grade: VV

Come and take a leisurely walk along one of the regions most famous walk routes - Witton Weavers Way. This is the first of the Weavers Way walks for the Weavers Way Walking and Cycling Festival. **Meet: Witton Country Park Visitor Centre, Preston Old** Road, Blackburn BB2 2TP Map Ref: SD 658 274

The Living Streets Blackburn **Town Walks - Fernhurst**

2 Miles Grade: 🗸 🚮

A walk around the Fernhurst area of Blackburn that takes in the streets and avenues named afterBlackburn Rovers players.See how many you can spot. The route is part of the SW Neighbourhood map project and every walker will receive a free copy of the map.

The walk starts at Blackburn Rovers Community Trust in the Darwen End of the stadium and will finish there with refreshments and an optional mini tour.

Meet: Blackburn Rovers Community Trust, Darwen End, Ewood Park, Blackburn BB2 4JF Map Ref: SD 678 255

Pleasington Priory Cycle

6 Miles Grade: 🗸 🗥 🚳

Join us at the Witton Park Cycle Centre for a leisurely ride along the River Darwen and up the hill to Pleasington Village. Involves some gradients and cycling along quiet roads. Bikes and helmets available. **Meet: Witton Country Park** Visitor Centre, Preston Old Road, Blackburn

BB2 2TP Map Ref: SD 658 274

Cycling for Beginners - Free Taster Session

2 Miles Grade: 🗸 🎒 🚳

If you have never learnt to ride or think you've forgotten how to - why not come and give it a go! Instructors will be on hand to get you going on a simple flat off-road route around Witton Park.

Meet: Witton Country Park Visitor Centre, Preston Old Road, Blackburn BB2 2TP Map Ref: SD 658 274

Tuesday os July zon

I0am **Billinge Scar Stroller**

4.5 Miles Grade: 🗸 🗸

Enjoy and discover a quiet area in rural Blackburn along old tracks and field paths in the Billinge Scar area, returning through Billinge woods. **Meet: Traffic Light Preston** New Road and Revidge Road crossroads, Blackburn BB2 6PS Map Ref: SD 715 227

Haslingden Grane

13 Miles Grade: VV

A long moorland hike on the moors above Grane Road including sections along the Rosendale Way. **Meet: Between Church** and Hoddlesden Reservoir. Johnson New Road, Hoddlesden, Darwen BB3 3NN Map Ref: SD 715 227

The Living Streets Blackburn Town Walks - Mill Hill

2 Miles Grade: 🗸 🚻

A walk around the Mill Hill area that takes in the industrial heritage area of Blackburn and green route to Witton Park. The route is part of the SW Neighbourhood map project and every walker will receive a free copy of the map. The walk starts at Mill Hill Community Centre and will finish there with refreshments.

Meet: Mill Hill Community Centre, New Chapel Street, Mill Hill, Blackburn BB2 4DT Map Ref: SD 669 265

The Living Streets Blackburn Town Walks - Livesey and **Pleasington**

2 Miles Grade: 🗸 😝

A walk around the Livesey and Pleasington area that takes in the Livesey loop around Livesey Branch Rd and Preston Old Rd. The route is part of the SW Neighbourhood map project and every walker will receive a free copy of the map. Meet: Cherry Tree Railway Station, Green Lane, Cherry Tree, Blackburn BB2 2TZ Map Ref: SD 660 264

Cycling Into Railway History 15 Miles Grade: 🗸 🗸 🌐

A long cycle ride from Witton Park to Martholme Viaduct at Great Harwood along the Leeds & Liverpool Canal and the old Blackburn-Padiham railway line. Involves some gradients and road cycling. Bikes and helmets available. **Meet: Witton Country Park** Visitor Centre, Preston Old Road, Blackburn BB2 2TP Map Ref: SD 658 274

10am

History Walk

2 Miles Grade: 🗸 🚻

A leisurely stroll in the company of the Ranger to uncover the fascinating history of Blackburn's restored Victorian park. Children must be supervised.

Meet: Corporation Park, **Gate House, Preston New** Road, Blackburn BB2 6AW Map Ref: SD 677 285

10:45am

Riotous Reelers



Come and take a leisurely walk along one of the regions most famous walk routes Witton Weavers Way. This is the second of the Weavers Way walks for the Weavers Way Walking and Cycling Festival. Return ticket needed from Blackburn which departs 10.35am **Meet: Cherry Tree Railway** Station, Green Lane, Cherry Tree, Blackburn BB2 2TZ Map Ref: SD 660 264

Pleasington Priory Cycle Ride

6 Miles Grade: 🗸 🗸 🚻 🚳

Join us at the Witton Park Cycle Centre for a leisurely ride along the River Darwen and up the hill to Pleasington Village. Involves some gradients and cycling along quiet roads. Bikes and helmets available. **Meet: Witton Country Park**

Visitor Centre, Preston Old Road, Blackburn BB2 2TP Map Ref: SD 658 274

2.30pm **Cycling for Beginners** - Free Taster Session

2 Miles Grade: 🗸 🎁 🚳 If you have never learnt to ride


or think you've forgotten how to - why not come and give it a go! Instructors will be on hand to get you going on a simple flat off-road route around Witton Park.

Meet: Witton Country Park Visitor Centre, Preston Old Road, Blackburn BB2 2TP Map Ref: SD 658 274

Over the Moors to **Hollinshead Hall**

5.5 Miles Grade: VVV

An evening 'stressbuster' walk, linking Darwen Moor with Roddlesworth Woods and visiting the ruins of the haunted manor house of Tockholes along the way. Meet: Vaughn's Country Café Car Park, Tockholes Road, Tockholes, Darwen



Thursday o7 July zon

Ham **Stroll Through Sunnyhurst** Woods

3 Miles Grade: 🗸 🗥

Join Age Concern's weekly walk for a pleasant saunter through the wildlife rich woodlands of Sunnyhurst - Darwen's 'jewel in the crown'.

Meet: Falcon Avenue (bottom) entrance to Sunnyhurst Woods, Darwen BB3 IQX Map Ref: SD 685 234

2pm Witton Park Wander 2.5 Miles Grade: 🗸 🌃


A gentle circular stroll from Witton to the Leeds & Liverpool Canal towpath and return to the park. **Meet: Witton Country Park Visitor Centre, Preston Old** Road, Blackburn. BB2 2TP Map Ref: SD 658 274

6:30pm - 8:30pm **Hoddlesden Round**

3 Miles Grade: 🗸 🗸

A walk exploring facinating features around Hoddlesden Village.

Meet: Village Centre Car Park, Queens St, Hoddlesden, nr Darwen BB3 3NQ Map Ref: SD 716 222



I0am

Tricky Tacklers 9.5 Miles Grade: 🗸 🖸

Come and take a leisurely walk along one of the regions most famous walk routes - Witton Weavers Way. This is the third of the Weavers Way walks for the Weavers Way Walking and Cycling Festival. **Meet: Sunnyhurst Wood** Visitor Centre, Off Earnsdale Road, Darwen BB3 0LA Map Ref: SD 678 230

10am **The Living Streets Blackburn** Town Walks - Meadowhead

2 Miles Grade: 🗸

A walk around the Meadowhead and the surrounding area. The route is part of the SW Neighbourhood map project and every walker will receive a free copy of the map. The walk starts at the Livsey All Age Centre on Scotland Bank Terrace and will finish there with

refreshments. Meet: Livesey Children & All Age Centre, Scotland Bank Terrace, Blackburn BB2 4NU Map Ref: SD 668 257

Ham **Stepback Stroll**

4 Miles Grade: 🗸 🌓

An easy paced walk following the historic tracks along the edge of Darwen Moor.

Meet: Vaughn's Country Café Car Park, Tockholes Road, Tockholes, Darwen BB3 0PA Map Ref: SD 665 215

6:30pm **Trundle up the Tower** 2 Miles Grade: 🗸 🛣 🌐

An early evening walk to Darwen's famous landmark - the Jubilee Tower, then back down to the 3 in a Bar pub for free food and free live entertainment, plus one free complimentary pint of Thwaites Wainwright beer - limited places, to book call 01254 55423.

Meet: 3 in a Bar, Belgrave Cottage, Belgrave Road, **Darwen** BB3 2RP Map Ref: SD 692 221





Safurday og July zon

A gradual climb up to the iconic

Jubilee Tower to enjoy the 360'

Meet: Sunnyhurst Pub,

3 Miles Grade: 🗸 🗸 🚳

Nordic Walking uses specially

It's a great low impact way to

you to the basics. To book call

(01254) 55423

Road, Blackburn

I2noon – 4pm

Tockholes Road, Darwen

BB3 IJX Map Ref: SD 678 230

Free Nordic Walking Taster

designed poles as an enhancement

of your normal walking technique.

improve your health and wellebeing.

The taster session will introduce

Meet: Witton Country Park

Visitor Centre, Preston Old

BB2 2TP Map Ref: SD 658 274

Herbert Parkinson Family

Come along and enjoy this annual

family friendly day. Take a walk along

the Herbert Parkinson Wildlife Trail;

take part in all the competitions and

rides; find a bargain at their seconds

sale and finish off with their famous

2 Miles Grade: 🗸 🚻 🗀

views - surely the best view in the

9:30am

Borough!

Session

Darwen Tower

5 Miles Grade: 🗸 🗸

Morning Walk



10:30am

Wacky Warpers

8.5 Miles Grade: 🗸 🗥 🔘 😂 Come and take a leisurely walk along one of the regions most famous walk routes - Witton Weavers Way. This is the fourth and final Weavers Way walks for the

Festival. Return ticket needed from Blackburn which departs 10.02am **Meet: Entwistle Railway** Station, Overshores Road, **Entwistle, Turton, Bolton** BL7 0LU Map Ref: SD 728 179

Weavers Way Walking and Cycling

Useful Information

Who Can Come?

- everyone is welcome, all walks and riding events are free unless stated otherwise
- **children under 16** are welcome but must be supervised by an adult

What to wear

- stout shoes or boots
- waterproofs and warm clothing

What to bring

- drinks and snacks
- **sunscreen** just in case!

How to find us

- by public transport there are good links around the Borough. Call the Travel information centre 01254 688040 or visit www.traveline.org.uk
- **by road** Junction 31 M6 or junctions 3 or 4 M65

Where to stay

• for local accommodation information:

Blackburn Visitor Centre 01254 688040